# Irvine Minnesota Inventory for Observation of Physical Environment Features Linked to Physical Activity

Training Protocol

To cite: Alfonzo, M., Day, K., & Boarnet, M. (2005). Irvine Minnesota Inventory for observation of physical environment features linked to physical activity. Training protocol. Accessed at: <a href="https://webfiles.uci.edu/kday/public/index.html">https://webfiles.uci.edu/kday/public/index.html</a>.

#### Instructions

⇒ This training protocol is intended to accompany the Codebook for the Inventory. It illustrates those features that will be observed that may need examples or clarification.

### **Segment Level Questions**

#### Kris Day:

Add marker that is not a sign with words

#### BIS,

### Neighborhood Entry Signs

1. Are there monuments or markers including neighborhood entry signs that indicate that one is entering a special district or area?

Yes

No









#### **Crosswalks**

2a. Consider the places on the segment that are intended for pedestrians to cross the street. How many of these places are marked for pedestrian crossing?

All	
Some	
None	
N/A	

#### Grossua Ks

2b. Determine what type of marking the crosswalks have? Mark all that apply.



White painted lines



Zebra striping



Colored painted



Different road surface or paving

White painted lines	Yes	No
Colored painted lines	Yes	No
Zebra striping	Yes	No
Different road surface or paving	Yes	No
Other	Yes	No


#### Gurbs Guis

3. Are there curb cuts at all places where crossing is expected to occur?

All expected crossing places have curb cuts

One ore more expected crossing places are missing a curb cut(s)

N/A (no curbs or no expected crossing places)



#### Ped Grossing Signs /Signals /System

4. Determine what type of **traffic/pedestrian signal(s)/system(s)** is/are provided? Mark all that apply.







Stop Sign



Yield Sign





Pedestrian activated signal



Ped Crossing Sign




Pedestrian Overpass

Traffic signal	Yes	No
Stop sign	Yes	No
Yield sign	Yes	No
Pedestrian activated signal	Yes	No
Pedestrian crossing sign	Yes	No
Pedestrian overpass/underpass/ bridge	Yes	No

#### Banners

7. Does the segment have banners that identify the neighborhood?

None Few Some/a lot







### Pedestrianized Street

8a. Is this a pedestrianized street?

Yes

No



### One-Way vs. Two Way

8b. Is the street a ...

Oneway

Two-way





One-way

Two-way

#### Allevs

9. Is this segment an alley?

Yes No





Left: alley behind buildings. Right: neighborhood where garages are all reached behind the homes, from the alley. No driveways are visible from the street.

#### Vehicle Lanes

8 lanes (includin g turning lanes)





3 lanes (including turning lane)

10. How many **vehicle lanes** are there? (Include turning lanes)

1	
2	
3	
4	
5	
6+	
N/A (no lanes for car travel)	



#### Views

Left: Significant open view. Right: Not a significant open view.



11a. Is this segment characterized by having **a significant open view** of an object or scene that is not on the segment? The view must be a prominent one.

Yes

No

11b. How attractive is the	Unattractive	Neutral	Attractive	N/A (no view)
open view?				

#### Land Uses

12a. What types of land uses are present on this area? Mark all that apply.

### Single Family Home - Detached



## Single Family Home/Duplex-Attached





### Town Homes, Condos, Apartments







### Mobile Homes







### Plazas, Squares







### Light Industrial



### Medium, Heavy Industrial



#### Vertical Mixed Use

12b. Are there buildings on this segment that contain vertical-mixed use, that is, the building has different land uses on different floors of the building?

Yes No N/A (no buildings/all buildings are one story





Residential on top, retail below

### Distinctive Retail Types

12c. Determine whether any of these **building types** are present (focusing on the form of the building).

Big box shops	Yes	No
Shopping mall	Yes	No
Strip mall/row of shops	Yes	No
Drive-thru	Yes	No

Big Box Shop



Shopping Mall







Strip Mall

Drive-thru

### Public Space

13a. Mark off all types of public space(s) on this segment and how attractive it is.

Park/playground	No space	Unattractive	Neutral	Attractive
Playing or sport field	No space	Unattractive	Neutral	Attractive
Plaza /square /courtyard	No space	Unattractive	Neutral	Attractive
Public garden	No space	Unattractive	Neutral	Attractive
Beach	No space	Unattractive	Neutral	Attractive
Other	No space	Unattractive	Neutral	Attractive



Park/playground



Playing or sport field



Plaza/square/courtyard





Public garden

Beach

Kris Day: Add N/A

#### Public Space

13b. Is it possible for the general public to **use the public space**(s)?

Yes No Unclear

#### Other Types of Land Uses

14. How many of these land uses are present on this segment?

Bars/night clubs	None	Few	Some/ A lot
Adult uses	None	Few	Some/ A lot
Check cashing stores/ pawn shops/bail bond stores	None	Few	Some/ A lot
Liquor stores	None	Few	Some/ A lot



Bars/night clubs



Adult uses



Bail bonds



Liquor store

#### Gathering Places

15. How many of the following gathering places are on this segment?

Restaurants	None	Few	Some/A lot
Coffee shops	None	Few	Some/A lot
Libraries/bookstores	None	Few	Some/A lot
"Corner" store	None	Few	Some/A lot
Art or craft galleries	None	Few	Some/A lot
Farmers' market	None	Few	Some/A lot
Other	None	Few	Some/lot



Restaurant



Coffee Shop



Library/bookstore



Corner Store





Farmers' Market

#### Nature Features

16. Are these nature features present on this segment?



Lake/pond



Fountain/reflecting pool



Open field/golf course



Stream/river/canal/creek

Lake/pond	Yes	No
Open field/ golf course	Yes	No
Fountain/reflecting pool	Yes	No
Stream/river/canal/creek	Yes	No
Ocean	Yes	No
Forest or woods	Yes	No
Mountain or hills	Yes	No
Desert	Yes	No



Ocean



Forest or woods



Mountain or hills



Desert

#### Existence of Barriers


17. Are the following barriers present on this segment. Check all that apply and whether barrier can be overcome (e.g. there is a pedestrian bridge)

Highway (elevated or below ground)	No barrier	Can be overcome	Can be somewhat overcome	Cannot be overcome
Railroad track	No barrier	Can be overcome	Can be somewhat overcome	Cannot be overcome
Impassable land use (e.g., gated community, major industrial complex, etc.)	No barrier	Can be overcome	Can be somewhat overcome	Cannot be overcome
River	No barrier	Can be overcome	Can be somewhat overcome	Cannot be overcome
Drainage ditches	No barrier	Can be overcome	Can be somewhat overcome	Cannot be overcome
Road with 6 or more lanes	No barrier	Can be overcome	Can be somewhat overcome	Cannot be overcome
Other	No barrier	Can be overcome	Can be somewhat overcome	Cannot be overcome


### Highway



### Railroad Track



#### Impassable Land Use (E.G., Gated) Community, Major Industrial Complex, Etc.)



### River



### Drainage Ditch



### Road With Six or More Lanes



### Sidewalks

18a. How many sides of the street have sidewalks?	0
	1
	2



This illustrates a sidewalk that is incomplete. For 18a, this would still count as having a sidewalk on that side of the street. For 18b, you would mark "yes" – it is incomplete on at least one side

18b. Is the **sidewalk complete** (on one or both sides)?

Yes

No

#### Sidewalks

18c. What is the condition or maintenance of the sidewalk?

Poor	
Moderate or good	
Under repair	
N/A (no sidewalk)	



Poor





Moderate or good



Under repair

18d. Is there a decorative or unique paving on that **covers most or all of the sidewalk** on the segment? (e.g., bricks, tile, etc.)

Yes No N/A



Sidewalk paving

#### Sidewalks

18e. Determine how much of the sidewalk is covered by these features that provide protection from sun, rain, and/or snow

	Arcades	No/little of sidewalk covered	Some/much of sidewalk covered	N/A
5	Awnings	No/little of sidewalk covered	Some/much of sidewalk covered	N/A
	Other	No/little of sidewalk covered	Some/much of sidewalk covered	N/A





Arcade Awning

### Buffers

18f. Is there is a buffer (for example, parked cars, landscaped "buffer" strip, etc.) between sidewalk or street.

Yes

No

N/A



Angled Street Parking



On-street Parking



Landscape "buffer"



Bollards

### Sidewalks/greenbelts/trails/paths

19. Are there sidewalks/greenbelts/trails/paths other than sidewalks along street?

Yes

No







The trail, off-road bike paths, and greenbelt system, above, are all examples of pedestrian pathways other than sidewalks that follow the street.

### Bieyele Lanes

20a. Are there bicycle lanes on the segment?

Yes

No

20b. How are the bicycle lanes demarcated?

On road, painted line/reflectors	
On road, physical separation	
Off road	
N/A (no bicycle lane)	





On Road – physically separated



Off Road

### Midblock Crossing

21a. Is there a marked mid-block crosswalk for pedestrians?

Yes

No



#### Midblock Grossing

21b. What type of marking do the crosswalks have? Mark all that apply.



White painted lines



Colored painted



Zebra striping



Different road surface or paving

White painted lines	Yes	No	N/A (no marked mid- block crossing
Colored painted lines	Yes	No	N/A (no marked mid- block crossing
Zebra striping	Yes	No	N/A (no marked mid- block crossing
Different road surface or paving	Yes	No	N/A (no marked mid- block crossing
Other	Yes	No	N/A (no marked mid- block crossing

# Steeppress

22. How **steep** or hilly is this segment? Mark all that apply.

Flat or	
gentle	
Moderate	
slope	
Steep	
slope	







Moderate



Steep

### Outdoor Dining

23. Determine how many **outdoor dining areas** (e.g. cafes, outdoor tables at coffee shops or plazas, etc) are located on the segment?

None

Few

Some/ A lot



### Street furniture

24a. Indicate how many of each of the following street furniture/sidewalk amenities is/are present on the segment.

Benches (not a bus stop), chairs and/or ledges for sitting	None	Few	Some/a lot
Bus stops with seating	None	Few	Some/a lot
Heat lamps	None	Few	Some/a lot
Bike racks	None	Few	Some/a lot









Benches Bus Stops Bike Racks

### Public Restrooms

25. Are there obvious **public restrooms** on this segment that are **clearly open to the public**?

Yes

No





#### Street Trees

26a. How many street trees are on this segment? (Do not include trees that are not on the public right of way; street trees are typically between the sidewalk and the street or if there is no sidewalk, trees usually line the street)

None/
few trees

Some trees/trees along most or entire segment



None/ few trees



Some trees/trees along most or entire segment

### Street Trees

26b. Is the sidewalk shaded by trees?

Yes/somewhat

No

N/A (no sidewalk)



Yes/ somewhat shaded



No shade

### Building Height

27. How many **stories** are most buildings on the segment?

1-2

3-4

5 or more Heights vary, no predominant height

N/A (no buildings)



1-2 stories



3-4 stories




5 or more stories

### Abandoned Buildings

28. Are there **abandoned buildings** on this segment?

None Few Some/ N/A (no buildings)



:still need pic of "no"

### Building Coverage

29. Does at least 50% of the segment have buildings?

Yes

No



### Bars on Windows

30. How many building windows on this segment have bars?

None

Few

Some/a lot

N/A (no windows/ no buildings)





### Front Porches

31. How many buildings on this segment have front porches?

None

Few

Some/ a lot\_ N/A (no buildings)





## Blank Street Walls

32. How much of the segment has blank walls or buildings with blank walls?

None Few Some / a lot



### tarayes

33a. How many buildings have garage doors facing the street?

None

Few

Some/ a lot N/A (no buildings)







None Few Some/ a lot

:still need pic for "not very visible"

#### tarayes

33b. How **prominent** are most garage doors when looking at the front of the buildings?

Very	
Somewhat	
Not very /not visible	
N/A (no garage doors facing the street)	







Somewhat

Not very/not visible

### Parking Structure

34a. Is there a **parking structure** visible on this segment (do not include parking structures that are completely underground)?

Yes

No



### Parking Structure

34b. Looking at the front of the parking structure on the street level floor, what is the predominant use that is visible to you?

Parking | Varied

Not parking

N/A (no parking structure)







Parking

Varied

No parking other uses

### Parking Lot

35. Is there a parking lot that "fronts" the street on either side of the segment?

Both sides	
One side	
No lots	



:still need pic for "few".

Not sure that "some/a lot" will make sense to non-planners. Can you use photo instead of plan?

#### Mays


driveways are visible on the

None

Few

Some/a lot





None Few Some/ a lot

### Building Maintenance

37. Describe the general maintenance of the buildings on this segment.

Attractive

Neutral

Unattractive

N/A (no buildings)







Neutral



Unattractive

:still need pic of unattractive

### Lanuscape Maintenance

38. Describe the general maintenance of the landscaping on this segment.

Attractive

Neutral

Unattractive

N/A (no ladscaping)







Neutral

Unattractive

#### Graffiti

39. How much graffiti is apparent on this segment?

None

Little

Some/ a lot



None



Little



Some/ a lot

#### Teijit!

40. How much litter is apparent on this segment?

None

Little

Some/ a lot

None





Little



Some/ a lot

### Dumpsters

41. Are there dumpsters visible on this segment?

None

Little

Some/ A lot







None

Little

Some/ A lot

### Overhead Wiring

42. Is there visible electrical wiring overhead on the segment?

None

Little

Some/ A lot



No overhead wiring



Little overhead wiring




Some/ A lot of overhead wiring

### Outdoor Lighting

43. Is there **outdoor lighting** on the segment? (Include lighting that is intended to light public paths and public spaces)

Yes

No



#### FLERING

44. Is there a freeway overpass/underpass connected to this segment?

Under a freeway	
overpass	
Next to a freeway	
IS a freeway overpass	
None of the above	



Under a freeway overpass



Next to a freeway



IS a freeway overpass

#### Kris Day:

Add Yes No response for each; cut "other"

46. Are there	Speed bump/speed hump/raised crosswalk or dips (that are intended to slow down traffic)	
measures on this segment	Rumble strips or bumps (includes dots, reflectors, raised concrete strips, etc.)	
that could slow	Curb bulb out/curb extension	
down traffic? Mark all that apply.	Traffic circle/roundabout	
	Median	
	Angled/ On-street parking (that runs along most or the entire segment - does not have to be on both sides of segment)	
	Other	

#### **Speed Hump, Raised Crosswalk**





### Curb Bulb Out/ Curb Extension





The curb "bulb out" shortens the distance across the street for pedestrians, and narrows lanes of traffic for vehicles.

### Traffic Circle/Roundabout



### Median







### Gul-de-sacs/Street Glosings

47a. Is there a cul-de-sac or permanent street closing on this segment?

Yes

No



Cul-de-sac



Street closing

47b. Is there a **pedestrian access point** or cut through
point that allows pedestrians to
go from one segment to another
even though vehicular traffic
may not be able to)?

Yes No Don't N/A know



Pedestrian access point

### Street Vendors/Stalls

51. How many **street vendors or stalls** are on this segment? (may be selling food, newspapers and magazines, etc; may sell from carts, semi-permanent or permanent stalls, or directly on the sidewalk; do not count newspaper racks; there must be a person "manning" the stall)

None Few So	me/a lot
-------------	----------





### Public Art

52. Is there public art that is visible on this segment?

Yes

No





### Billboards/Posters

53. Are there billboards present on this segment?

None

Few

Some/a lot







None Few Some/ a lot

# **Setting Level Questions**

#### Kris Day:

Please update to fit revised version of instrument

1b. Which of these dominant land uses best describes this setting?

Residential	
Mixed use	
Other	

Residential





Mixed Use

Other





Other

### Presence of railroad

8. Is there a railroad/railroad track present in this setting?

Yes

No

